## **AERIAL MAP**

Case Number: SE24-45800

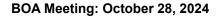
Parcel: 22715-000-00 & 22714-000-00

**Property Size:** Approximately 1.05 acres

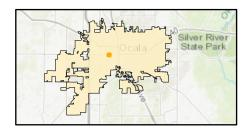
Land Use Designation: Neighborhood

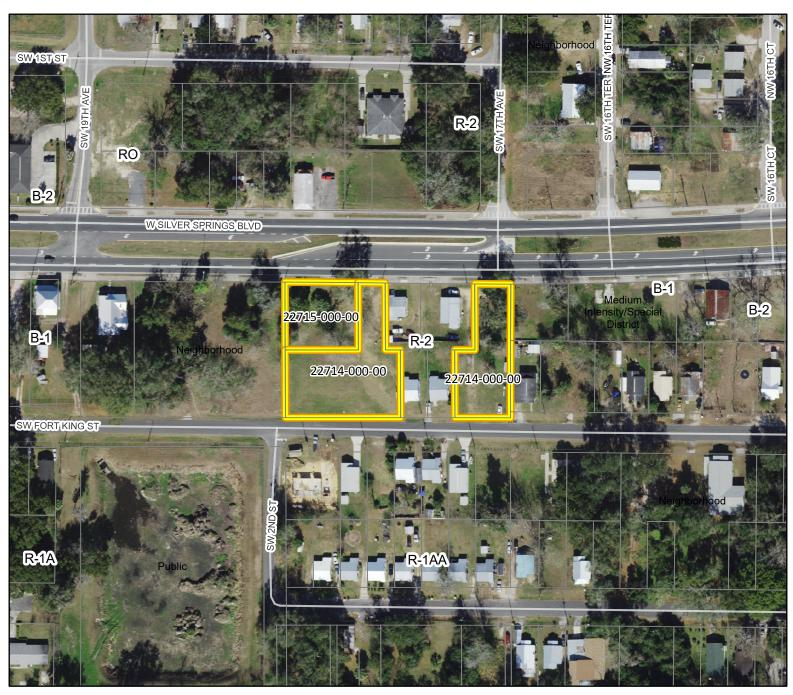
R-2. Two-Family Residential Zoning: Proposal:

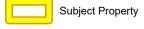
A request for a special exception to allow a church and associated on and off-site parking within an R-2, Two-Family Residential district.



**Location Map** 







Parcels

500 Feet 0



