CASE MAP

Case Number: ZON23-45443 24272-001-00 Parcel:

Property Size: Land Use Designation:

Zoning: Proposal: Approximately 11.61 acres

Employment Center

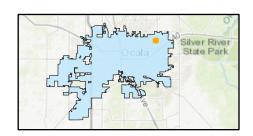
PUD-09: Planned Unit Development

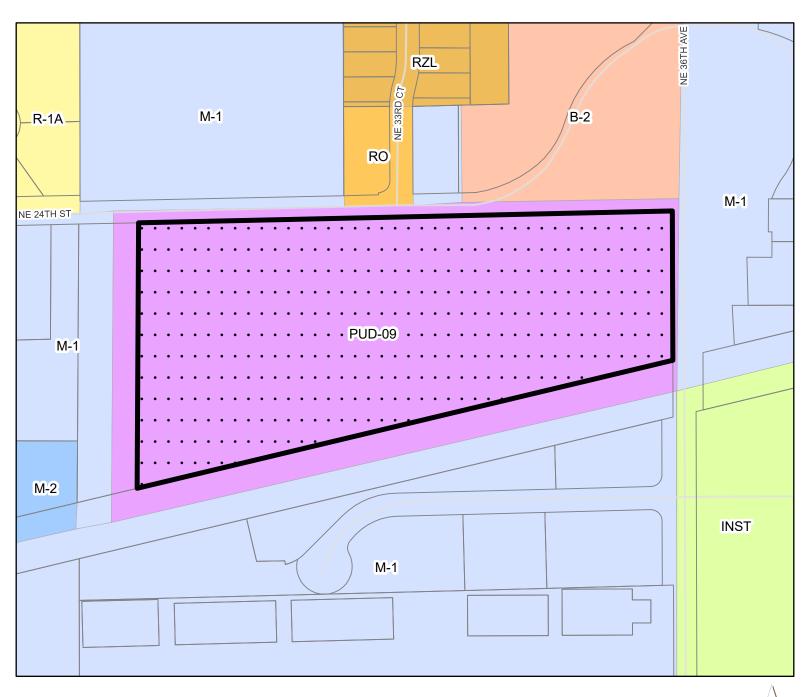
A request to rezone from PUD-09, Planned Unit Development, to M-1, Light Industrial, for property located in the 3400 block of NE 36th


Avenue, in proximity to the southwest corner of NE 36th Avenue and

NE 24th Street, north of the CSX Railroad.

P&Z Meeting: March 11, 2024 **Location Map**









Prepared by the City of Ocala **Growth Management Department** by ewjohnson on 2/20/2024